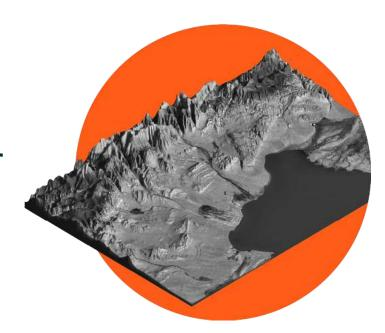


LAND MANAGEMENT

Enterprise-grade speed and flexibility tailored to meet your most demanding land management requirements.

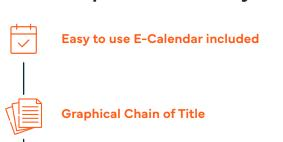


W Energy Software's Land Management Solution is a new generation of software designed specifically for the modern land department of today. It includes best practices derived from years of expertise by land experts.

66

Intuitively manage commitments, expirations, acreage, and provisions on a modern platform to scale operational efficiency without sacrificing customizability.

Meet Ever-Changing Land Needs with unique functionality







Rapid, precise, and scalable digitalization in the cloud

Critical Capabilities:



Shares same Platform with Master Data, Division Orders, Revenue, Cost, and Financial Accounting

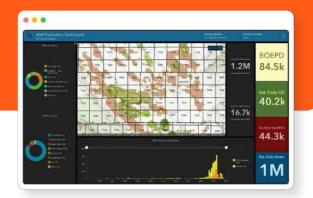


Easily Configurable In-System Approval Processing



Flexible data entry to fit your needs

W Energy integrated GIS creates and manages land agreement polygons, allowing real-time spatial reporting of land data, and even automatic generation of quartered sections.



Top outcomes we deliver.

Accurate Acreage Reporting

Land Data Integrity

Intuitive User Interface to easily find your data

•••••••

•••••••

Single platform capabilities uniting Land, Accounting, and Production Capabilities

Advanced Cross Referencing logically links data records and keeps them in-sync

••••••

Driving Productivity to new levels in the Land Department



